

See if you can match these places from the Old Testament with their pictures and descriptions.

- 1. DEAD SEA
- 2. SINAI
- **3. JERICHO**
- 4. JERUSALEM
- 5. RED SEA
- 6. DAMASCUS
- 7. ASSYRIA
- 8. NINEVEH
- 9. EGYPT
- **10. JORDAN RIVER**
- 11. VALLEY OF ELAH
- **12. MOUNT CARMEL**
- 13. BABYLON
- 14. BETHLEHEM **15. SHUSHAN**

(OR SUSA)

Find clues in the Bible Dictionary or the Bible Maps at the back of the LDS edition of the Bible or online at scriptures.lds.org.*

ALL PHOTOGRAPHS BY ISTOCK/ THINKSTOCK UNLESS OTHERWISE NOTED



Where Moses saw the burning bush and later received the law, including the Ten Commandments.





Kingdom that was prominent in the Middle East for about 2,000 years; at different times, both a place of refuge and a place of bondage for God's people; Abraham went here; Joseph was sold into slavery here, became a ruler, and saved his family from famine; Jacob's descendants lived here, were enslaved, and then were delivered by Moses.

Main city in an empire that dominated

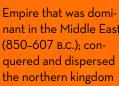
in the Middle East from about 607 to

538 B.C.; Israelites were taken here as

captives after being conquered.





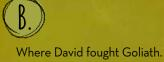






nant in the Middle East of Israel (the 10 tribes).



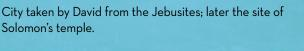




D.

Where Esther lived; capital of the Persian Empire.







Its waters will be "healed" by waters flowing out of the temple at

Jerusalem.

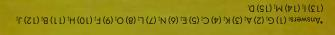


Its waters were divided so that Joshua and the Israelites could cross it and enter the promised land after wandering in the wilderness. Its waters were divided so that Moses and the Israelites could cross it and escape their captivity.





Where Ruth and Boaz lived; where King David was born and anointed king.











Where Joshua led an unconventional battle involving trumpets, shouting, and falling walls.

Capital of the Assyrian empire; Jonah was sent to preach repentance here.